

Driving directions to Douglas Byrd High School 1624 Ireland Dr, Fayetteville, NC 28304
















[Andrew Jackson Hwy/US-74 E](#)

3 hours 6 mins

136 mi



333 Jeremiah Blvd
Charlotte, NC 28262

1. Head **northwest** on **Jeremiah Blvd** toward **The Roman Rd**  335 ft
2. Take the 1st **left** onto **The Roman Rd**  0.6 mi
3. Turn **left** at **W Sugar Creek Rd**  0.2 mi
4. Turn **right** to merge onto **I-85 S**  2.5 mi
5. Take exit **38** for **S U.S 21** toward **Columbia**  0.9 mi
6. Merge onto **I-77 S/US-21 S**  1.5 mi
7. Take exit **11** for **I-277 S/Brookshire Frwy E/N Carolina 16 S**  0.6 mi
8. Merge onto **N Carolina 16 S/I-277 S**  1.8 mi
9. Take exit **2B** on the **left** to merge onto **Andrew Jackson Hwy/US-74 E** toward **N Carolina 27 E/Independence Blvd**  68.6 mi
10. Continue onto **I-74 E**  11.0 mi
11. Continue onto **Andrew Jackson Hwy/US-74 E**  6.9 mi
12. Turn **left** at **N Carolina 1148/N Carolina 144 E/Morgan St**
Continue to follow **N Carolina 144 E**  12.0 mi
13. Turn **left** at **Main St/US-401 N**
Continue to follow **US-401 N**  26.9 mi
14. Continue onto **Raeford Rd**  1.6 mi
15. Turn **right** at **Ireland Dr/State Rd 1219**
Destination will be on the right  0.7 mi



1624 Ireland Dr
Fayetteville, NC 28304